
REPORT TO CITY COUNCIL



Approved by: Will/Tackett, Community Development Director Council Meeting of: September 6, 2023 Agenda Number: _____C-2____

SUBJECT:

Public Hearing Regarding Annexation No. 1 (Madera Place Apartments) into Community Facilities District No. 2013-1 Under the Mello Roos Community Facilities Act of 1982 and Related Actions

RECOMMENDATION:

That Council consider the following:

- 1. Hold the Public Hearing.
- Adopt a resolution of the City Council (Council) of the City of Madera authorizing Annexation of Territory (Annexation No. 1) to Community Facilities District No. 2013-1 (CFD 2013-1); authorizing the Levy of a Special Tax; and Submitting the Levy of Tax to the Qualified Electors.
- 3. Conduct the Election of the Qualified Electors of Annexation No. 1.
- 4. Adopt a resolution of the Council of the City of Madera Making Certain Findings, Declaring and Certifying the Results of an Election, and Adding the Territory Identified as Annexation No. 1 to CFD 2013-1 (Public Services).

SUMMARY:

At the Council's August 2, 2023 meeting, the Council approved a resolution adopting a boundary map depicting the territory proposed for annexation (RES 23-134), and approved a resolution declaring the City's intention to annex the proposed territory into CFD 2013-1 (RES 23-135). At the regularly scheduled meeting on September 6, 2023, after the close of the public hearing, the Council has two resolutions to consider. The first resolution sets forth the Council's approval to annex territory to CFD 2013-1 and to levy a special tax. The first resolution also sets September 6, 2023 as the date for the annexation election, and refers to the annexation map showing the

parcels to be annexed. The second resolution is for adoption by the Council after the results of the election are announced by the City Clerk. The second resolution also directs the filing of the Notice of Special Tax Lien against the annexed property to provide authority for City to collect the special tax.

DISCUSSION:

On March 20, 2013, by Resolution No. 13-41, the City Council established CFD 2013-1, a Mello Roos Community Facilities District with the intention that future development within the City would annex into this district. The special taxes collected from the property owners within the district are used for the funding of police and fire protection services, storm drain infrastructure maintenance and operations, and park maintenance. Property owner assessments are paid as a component of the property tax collection process. As was originally envisioned with the establishment of the CFD, future residential projects not included in the initial formation process are required to go through an annexation process in order to be included in CFD 2013-1. Projects may be annexed one at a time, or in a group if they are ready at the same time.

The Madera Place Apartments Project (Phase 2 of the Madera Family Apartments Project) is prepared to proceed with the annexation process into CFD 2013-1. The project includes the development of 32 affordable multi-family residential units. The boundaries of the project consist of the area within the original Assessor's Parcel Number (APN) 012-460-004-000 as depicted on Attachment 3.

Table 1: Project Overview			
Project Name	Owner	Units	Location
Madera Place Apartments (Phase 2 of Madera Family Apartments Project)	Madera 2 L P	32	East side of Stadium Road between Milano Ln & West Pecan Avenue

The conditions of approval for the Project originally required annexation into CFD 2005-1, which was established as an annexable district to provide funding to offset the increased cost for Public Services created by new development. On February 6, 2013, the Council adopted Resolution No. 13-24 declaring its intent to establish CFD No. 2013-1, a new CFD for the Madera Family Apartments Project established in-lieu of CFD 2005-1 in order to account for special advance prepayment of the special tax and to allow the "regular" special tax to be assessed after the affordability covenant expires.

Subsequently, on March 20, 2013, the Council adopted: (1) Resolution No. 13-41 to establish CFD No. 2013-01 and to authorize the levy of special tax to finance services; (2) Resolution No. 13-42 calling a special election, submitting proposition to voters and establishing an appropriations limit; and, (3) Resolution No. 13-43 declaring the results of the special election for the Phase 1 portion of the Madera Family Apartments Project.

This, Madera Place Apartments (Phase 2 of the Madera Family Apartments Project), will comprise the 1st annexation to CFD No. 2013-01 (Attachment 4).

FINANCIAL IMPACT:

As an alternative to the annual assessment of the special tax which typically occurs, the developer has proposed to prepay the special tax for a period of 30 years.

The proposed prepayment was derived from utilizing a present value calculation to assess what the total amount of the future payments is worth today. Utilizing the same terms originally authorized by the City Council, the discount rate used to calculate present value was limited to 5% and that rate was incorporated into the calculations. Based on these calculations, the prepayment amount would be \$7,040.58 per unit for the 30-year term, collected prior to the issuance of occupancy.

The estimated total revenue that will be received by the City (Fund 48040000) for the 32 units in Annexation No. 1 to CFD 2013-1 for the initial 30-year term will be \$225,298.64. The maximum special tax rate includes an Annual Escalation Factor therefore, this amount will escalate over time and become due annually in the subsequent Fiscal Year following the 30-year prepayment term.

The proposed prepayment should provide a financial mechanism to cover the cost of providing services to the affordable housing project in a fashion very similar to what the annual CFD assessments would accomplish. After reviewing the request, staff believes the proposed prepayment is a reasonable accommodation for the affordable housing project.

ALTERNATIVES:

The City Council adopted Ordinance 903 C.S. on April 3, 2013, authorizing the levy of a Special Tax within CFD 2013-1 commencing in fiscal year 2013/2014 and each year thereafter. The Council could, at its discretion, consider alternative methods for funding the necessary services that are demanded by residential development and supported by CFD 2013-1. Amendment of the ordinance would be required.

ATTACHMENTS:

1. Resolution of Annexation and Calling for Election

Exhibit A – Rate and Method of Apportionment Exhibit B – Ballot

2. Resolution of Results of Election

Exhibit A – Statement of Votes Cast Exhibit B – Annexation No. 1 Map

- Exhibit C List of Properties
- 3. Madera Family/Place Apartments Site Plan
- 4. CFD 2013-1 Map

ATTACHMENT 1 Resolution of Annexation and Calling for Election

Including: Exhibit A – Rate and Method of Apportionment Exhibit B – Ballot

RESOLUTION NO.

A RESOLUTION OF THE CITY COUNCIL OF THE CITY OF MADERA, CALIFORNIA, AUTHORIZING THE ANNEXATION OF TERRITORY (ANNEXATION NO. 1) TO COMMUNITY FACILITIES DISTRICT NO. 2013-1 (PUBLIC SERVICES), AUTHORIZING THE LEVY OF A SPECIAL TAX, AND SUBMITTING THE LEVY OF TAX TO THE QUALIFIED ELECTORS

WHEREAS, this City Council ("Council"), on August 2, 2023, adopted Resolution No. 23-135, (hereafter referred to as the "Resolution of Intention") stating its intention to annex territory to City of Madera Community Facilities District No. 2013-1 (Public Services) (hereafter referred to as "CFD No. 2013-1"), pursuant to the Mello-Roos Community Facilities Act of 1982, as amended (hereafter referred to as the "Act"); and

WHEREAS, a copy of the Resolution of Intention, which states the authorized services to be provided and financed by CFD No. 2013-1, and a description and map of the proposed boundaries of the territory to be annexed known as Madera Place Apartments being the second phase of the Madera Family Apartment Project ("Annexation No. 1") to CFD No. 2013-1, is on file with the City Clerk and the provisions thereof are fully incorporated herein by this reference as if fully set forth herein. Annexation No. 1 will consist of 32 affordable multi-family units located on the east side of Stadium Road between Milano Lane & West Pecan Avenue; and

WHEREAS, on September 6, 2023, the Council held a noticed public hearing as required by the Act and the Resolution of Intention relative to the proposed annexation of territory to CFD No. 2013-1; and

WHEREAS, at said hearing all interested persons desiring to be heard on all matters pertaining to the annexation of territory to CFD No. 2013-1 and the levy of said special taxes within the area proposed to be annexed were heard and a full and fair hearing was held; and

WHEREAS, prior to the time fixed for said hearing, written protests had not been filed against the proposed annexation of territory to CFD No. 2013-1 by (i) 50% or more of the registered voters, or six registered voters, whichever is more, residing in CFD No. 2013-1, or (ii) 50% or more of the registered voters, or six registered voters, whichever is more, residing in the territory proposed to be annexed to CFD No. 2013-1, or (iii) owners of one-half or more of the area of land in the territory proposed to be annexed to CFD No. 2013-1; and

WHEREAS, a boundary map for Annexation No. 1 to CFD No. 2013-1 has been filed with the County Recorder of the County of Madera, which map shows the territory to be annexed in these proceedings, and a copy thereof is on file with the City Clerk.

NOW, THEREFORE, BE IT RESOLVED, determined and ordered by the City Council for the City of Madera as follows:

SECTION 1. Recitals. The above recitals are all true and correct.

SECTION 2. Prior Proceedings. All prior proceedings taken by this Council with respect to CFD No. 2013-1 and the proposed annexation of territory thereto have been duly considered and are hereby determined to be valid and in conformity with the Act.

SECTION 3. Boundaries. The description and map of the boundaries of the territory to be annexed to CFD No. 2013-1, on file with the City Clerk are hereby finally approved, are incorporated herein by reference, and shall be included within the boundaries of CFD No. 2013-1, and said territory is hereby annexed to CFD No. 2013-1, subject to voter approval of the levy of the special taxes therein as hereinafter provided.

SECTION 4. Services. The services which CFD No. 2013-1 is authorized to finance are in addition to those provided in or required for the territory within CFD No. 2013-1 and the territory to be annexed to CFD No. 2013-1 and will not be replacing services already available. A general description of the services to be financed is as follows:

Police protection services and fire protection and suppression services, including but not limited to (i) the costs of contracting services, (ii) equipment, vehicles, ambulances and paramedics, fire apparatus, supplies, (iii) the salaries and benefits of City staff that directly provide police protection services and fire protection and suppression services and other services as defined herein, respectively, and (iv) City overhead costs associated with providing such services within the District. On each July 1 following the Base Year the increases attributed to salaries and benefits shall be calculated and limited to the increase based on the Annual Escalation Factor as provided in the Rate and Method of Apportionment of the Special Taxes. The Special Tax will finance Services that are in addition to those provided in or required for the territory within the District and will not be replacing services already available. The Special Tax provides only partial funding for police and fire services.

Park Maintenance of the City of Madera, including but not limited to, labor, material, administration, personnel, equipment, and utilities necessary to maintain park improvements within the District, including recreational facilities, trees, plant material, sod, irrigation systems, sidewalks, drainage facilities, weed control and other abatements, public restrooms, signs, monuments, and associated appurtenant facilities located within the District. Storm drainage system maintenance and operations of the City of Madera, including but not limited to, labor, material, administration, personnel, equipment, and utilities necessary to maintain and operate the storm drainage system within the District.

SECTION 5. Special Taxes. It is the intention of this legislative body that, except where funds are otherwise available, a special tax sufficient to pay for said services to be provided in CFD No. 2013-1 and the territory proposed to be annexed as part of Annexation No. 1, secured by recordation of a continuing lien against all non-exempt real property in Annexation No. 1, will be levied annually within the boundaries of Annexation No. 1 from and after the annexation of such property to CFD No. 2013-1. The special taxes shall be those as originally authorized through the formation of CFD No. 2013-1 and adopted by Ordinance of this legislative body, and no changes or modifications are proposed in the special taxes from those as originally set forth and made applicable to CFD No. 2013-1.

For particulars as to the rate and method of apportionment of the proposed special tax (the "RMA"), reference is made to the attached and incorporated Exhibit "A," which sets forth in sufficient detail the method of apportionment to allow each landowner or resident within the Annexation No. 1 to clearly estimate the maximum annual amount that said person will have to pay on said special tax.

SECTION 6. No Majority Protest. Written protests against the annexation of the territory in Annexation No. 1 to CFD No. 2013-1 have not been received by the Council. The proposed special tax to be levied within Annexation No. 1 has not been precluded by majority protest.

SECTION 7. Election. The provisions of the Resolution of Intention of the City each as heretofore adopted by this Council are by this reference incorporated herein, as if fully set forth herein.

(a) Pursuant to the provisions of the Act, the proposition of the levy of the special tax within Annexation No. 1 shall be submitted to the voters within Annexation No. 1 at a special election called therefor as hereinafter provided. This Council hereby finds that fewer than 12 persons have been registered to vote within Annexation No. 1 for each of the 90 days preceding the close of the hearing heretofore conducted and concluded by this Council for the purposes of these annexation proceedings. Accordingly, and pursuant to Section 53326 of the Act, this Council finds that for purposes of these proceedings the qualified electors are the landowners within Annexation No. 1 and that the vote shall be by said landowners, each having one vote for each acre or portion thereof such landowner owns in Annexation No. 1.

(b) Pursuant to Section 53326 of the Act, the election shall be conducted by mail ballot under section 1340 of the California Elections Code. The Council called

a special election to consider the measures described and incorporated as Exhibit "A," which election will be conducted on September 6, 2023 (hereafter referred to as "Election Day"). The City Clerk is the election official to conduct the election and provided each landowner in the territory to be annexed to CFD No. 2013-1, a ballot in the form of Exhibit "B", which form is hereby approved. The City Clerk has accepted the ballots of the qualified electors received prior to 6:00 p.m. on Election Day, whether received by mail or by personal delivery.

(c) This Council hereby further finds that the provision of Section 53326 of the Act requiring a minimum of 90 days to elapse before said election is for the protection of voters, that the voters have waived such requirement and the date for the election hereinabove specified is established accordingly.

Section 8. Election Procedures. The procedures to be followed in conducting the election shall be as follows:

(a) Pursuant to Section 53326 of the California Government Code, ballots for the Special Election shall be distributed to the qualified electors by the City Clerk by mail or by personal service.

(b) Pursuant to applicable sections of the California Elections Code governing the conduct of mail ballot elections of cities, and in particular Division 4 (commencing with Section 4000) of that Code with respect to election conducted by mail, the City Clerk, or designated official shall mail or deliver to each qualified elector an official ballot in the appropriate form attached hereto as Exhibit "B," and shall also mail or deliver to all such qualified electors a ballot pamphlet and instructions to voter, a return identification envelope addressed to the City Clerk for the return of voted official ballots.

(c) The official ballot to be mailed or delivered by the City Clerk to each landowner-voter shall have printed or typed thereon the name of the landownervoter and the number of votes to be voted by the landowner-voter and shall have appended to it a certification to be signed by the person voting the official ballot which shall certify that the person signing the certification is the person who voted on the official ballot, and if the landowner-voter is other than a natural person, that he or she is an officer of or other person affiliated with the landowner-voter entitled to vote such official ballot, that he or she has been authorized to vote such official ballot on behalf of the landowner-voter, that in voting such official ballot it was his or her intent, as well as the intent of the landowner-voter, to vote all votes to which the landowner-voter is entitled based on its land ownership on the propositions set forth in the official ballot as marked thereon in the voting square opposite each such proposition, and further certifying as to the acreage of the landowner-voter's land ownership within Annexation No. 1 to CFD No. 2013-1.

(d) The return identification envelope mailed or delivered by the City Clerk to each landowner-voter shall have printed or typed thereon the following: (i) the name of the landowner, (ii) the address of the landowner, (iii) a declaration under penalty of perjury stating that the voter is the landowner or the authorized representative of the landowner entitled to vote on the enclosed ballot and is the person whose name appears on the identification envelope, (iv) the printed name and signature of the voter, (v) the address of the voter, (vi) the date of signing and place of execution of the declaration, and (vii) a notice that the envelope contains an official ballot and is to be opened only by the City Clerk.

(e) The information to voter form to be delivered by the City Clerk to the landowner-voters shall inform them that the official ballots shall be returned to the City Clerk properly voted as provided thereon and with the certification appended thereto properly completed and signed in the sealed return identification envelope with the certification thereon completed and signed and all other information to be inserted thereon properly inserted by 6:00 p.m. on the 6th day of September 2023; provided that if all qualified electors have voted, the elections shall be closed with the concurrence of the City Clerk.

(f) Upon receipt of the return identification envelopes, which are returned prior to the voting deadline on the date of the elections, the City Clerk shall canvass the votes cast in the election and shall file a statement with the City Council as to the results of such canvass and the election on each proposition set forth in the official ballot.

SECTION 9. Certification. The City Clerk shall certify to the adoption of this resolution.

SECTION 10. Effective Date. This resolution is effective immediately.

EXHIBIT A TO RESOLUTION OF ANNEXATION

CITY OF MADERA COMMUNITY FACILITIES DISTRICT NO. 2013-1 ANNEXATION NO. 1 RATE AND METHOD OF APPORTIONMENT

A Special Tax of Community Facilities District No. 2013-1 of the City of Madera (the "District") shall be levied on all Assessor's Parcels in Annexation No. 1 of the District (the "Annexation") and collected each Fiscal Year commencing in Fiscal Year 2024-25 in an amount determined by the City through the application of the rate and method of apportionment of the Special Tax set forth below. All of the real property in the Annexation, unless exempted by law or by the provisions hereof, shall be taxed for the purposes, to the extent and in the manner herein provided.

A. <u>DEFINITIONS</u>

The terms hereinafter set forth have the following meanings:

"Act" means the Mello-Roos Community Facilities Act of 1982, being Chapter 2.5, Part 1, Division 2 of Title 5 of the Government Code of the State of California, as amended, which authorizes the establishment of the District to finance: a) police protection services, and b) fire protection and suppression services, c) park maintenance, d) storm drainage system operation and maintenance and other services as defined herein including but not limited to ambulance and paramedic services.

"Administrative Expenses" means the actual or estimated costs incurred by the City as administrator of the District to determine, levy and collect the Special Taxes, including the proportionate amount of the salaries and benefits of City employees whose duties are directly related to administration of the District and the fees of consultants, legal counsel, the costs of collecting installments of the Special Taxes upon the general tax rolls, preparation of required reports; and any other costs required to administer the District as determined by the City.

"Annexation" means Annexation No. 1 of the District.

"Annual Escalation Factor" means the greater of the increase in the annual percentage change of the All Urban Consumers Consumer Price Index (CPI) or three percent (3%). The annual CPI used shall be for the area of San Francisco-Oakland-San Jose, CA as reflected in the then-current April update. The annual CPI used shall be as determined by the United States Department of Labor, Bureau of Labor Statistics, and may be obtained through the California Division of Labor Statistics and Research (www.dir.ca.gov/dlsr). If the foregoing index is not available, the District Administrator shall select a reasonably comparable index.

"Assessor's Parcel" means a lot or parcel shown in an Assessor's Parcel Map with an assigned assessor's parcel number.

"Assessor's Parcel Map" means an official map of the Assessor of the County designating parcels by assessor's parcel number.

"Base Year" means Fiscal Year ending June 30, 2024.

"Building Permit" means a permit for new construction for a residential dwelling or nonresidential structure. For purposes of this definition, "Building Permit" shall not include permits for construction or installation of retaining walls, utility improvements, or other such improvements not intended for human habitation.

"Certificate of Occupancy" means a document issued by the City certifying that the building is compliant with applicable building codes and other laws and indicating it to be in a condition suitable for occupancy.

"City" means the City of Madera.

"Council" means the City Council of the City of Madera, acting as the legislative body of the District.

"County" means the County of Madera, California.

"Developed Property" means all Taxable Property, exclusive of Property Owner Association Property, Non-Residential Property, or Public Property, for which a Building Permit was issued prior to May 1st preceding the Fiscal Year in which the Special Tax is being levied.

"District Administrator" means an official of the City, or designee thereof, responsible for determining the Special Tax Requirement and providing for the levy and collection of the Special Taxes.

"District" means Community Facilities District No. 2013-1 of the City of Madera.

"Entitled Property" means an Assessor's Parcel and/or Lot in the Annexation, which has a Final Map recorded prior to January 1st preceding the Fiscal Year in which the Special Tax is being levied, but for which no Building Permit has been issued prior to the May 1st preceding the Fiscal Year in which the Special Tax is being levied. The term "Entitled Property" shall apply only to Assessors' Parcels and/or Lots, which have been subdivided for the purpose of residential development, excluding any Assessor's Parcel that is designated as a remainder parcel determined by final documents and/or maps available to the District Administrator.

"Final Map" means an Assessor's Parcel Map, a final subdivision map, other parcel map, other final map, other condominium plan, or functionally equivalent map that has been recorded in the Office of the County Recorder.

"Fiscal Year" means the period starting July 1 and ending on the following June 30.

"Land Use Class" means any of the classes listed in Table 1.

"Lot" means property within a recorded Final Map identified by a lot number for which a Building Permit has been issued or may be issued.

"Maximum Special Tax" means the maximum Special Tax, determined in accordance with Section C below that can be levied in the Annexation in any Fiscal Year on any Assessor's Parcel.

"Multi-Family Residential" means all Assessor's Parcels of Developed Property for which a Building Permit has been issued for purposes of constructing a residential structure consisting of two or more residential units that share common walls, including, but not limited to, duplexes, triplexes, town homes, condominiums, and apartment units.

"Non-Residential Property" means all Assessors' Parcels for which a Building Permit(s) has been issued for non-residential use and does not contain any residential units as defined under Single Family Residential or Multi-Family Residential.

"Property Owner Association Property" means any property within the boundaries of the District that is owned by, or irrevocably dedicated as indicated in an instrument recorded with the County Recorder to a property owner association, including any master or sub-association.

"Proportionately" means in a manner such that the ratio of the actual Special Tax levy to the Maximum Special Tax is equal for all Assessor's Parcels within each Land Use Class.

"Public Property" means any property within the boundaries of the District that is, at the time of the District formation or at the time of an annexation, expected to be used for rightsof-way, parks, schools or any other public purpose and is owned by or irrevocably offered for dedication to the federal government, the State, the County, the City or any other public agency.

"Service Costs" means the estimated and reasonable costs of providing police protection services and fire protection and suppression services, including but not limited to (i) the costs of contracting services, (ii) equipment, vehicles, ambulances and paramedics, fire apparatus, supplies, (iii) the salaries and benefits of City staff that directly provide police protection services and fire protection and suppression services and other services as defined herein, respectively, (iv) City overhead costs associated with providing such services within the District, (v) park maintenance, and (vi) storm drainage system operation and maintenance. On each July 1 following the Base Year, the increases attributed to salaries and benefits shall be calculated and limited to the increase based on the Annual Escalation Factor. The Special Tax will finance Services that are in addition to those provided in or required for the territory within the District and will not be replacing Services already available. The Special Tax provides only partial funding for police services, fire suppression and protection services, park maintenance, and storm drainage system operation and maintenance.

"Single-Family Residential" means all Assessor's Parcels of Developed Property for which a Building Permit(s) has been issued for purposes of constructing one single-family residential dwelling unit.

"Special Tax" means the Special Tax to be levied in each Fiscal Year on each Assessor's Parcel of Taxable Property to fund the Special Tax Requirement and shall include Special Taxes levied or to be levied under Sections C and D, below.

"Special Tax Requirement" means that amount required in any Fiscal Year for the District to: (i) pay for Service Costs; (ii) pay reasonable Administrative Expenses; (iii) pay any amounts required to establish or replenish any reserve funds; and (iv) pay for reasonably anticipated delinquent Special Taxes based on the delinquency rate for Special Taxes levied in the previous Fiscal Year; less any surplus of funds available from the previous Fiscal Year's Special Tax levy.

"State" means the State of California.

"Taxable Property" means all of the Assessor's Parcels within the boundaries of the District and any future annexation to the District that are not exempt from the Special Tax pursuant to law or as defined herein.

"Tax-Exempt Property" means an Assessor's Parcel not subject to the Special Tax. Tax-Exempt Property includes: (i) Public Property, (ii) Property Owner Association Property, (iii) Non-Residential Property, and (iv) Undeveloped Property.

"Undeveloped Property" means, for each Fiscal Year, all Assessor's Parcels of Taxable Property not classified as Developed Property or Entitled Property, including an Assessor's Parcel that is designated as a remainder parcel and is not identified as potential Public Property by any final documents and/or maps available to the District Administrator.

"Unit" means any separate residential dwelling unit in which a person or persons may live, which comprises an independent facility capable of conveyance separate from adjacent residential dwelling units and is not considered to be for commercial or industrial use.

B. <u>ASSIGNMENT TO LAND USE CATEGORIES</u>

Each Fiscal Year using the definitions above, all Taxable Property within the Annexation shall be classified as Developed Property, Entitled Property, or Undeveloped Property. Developed Property shall be further classified as Developed Single-Family Residence or Developed Multi-Family Residence. The tables below reflect the Special Tax for Fiscal Year ending June 30, 2024 and in each subsequent year, thereafter, the Maximum Special Tax in Tables 1 and 2 shall be increased in accordance with the Annual Escalation Factor.

C. <u>MAXIMUM SPECIAL TAX RATE</u>

1. Developed Property

TABLE 1Maximum Special TaxSingle-Family Residence and Multi-Family Residence

Land Use Class	Description	Maximum Special Tax Per Unit
1	Single-Family Residence	\$598.63 per Unit
2	Multi-Family Residence	\$548.59 per Unit

On each July 1 following the Base Year (i.e., July 1, 2024), the Maximum Special Tax Rates in Table 1 shall be increased in accordance with the Annual Escalation Factor.

2. Entitled Property

TABLE 2 Maximum Special Tax for Entitled Property Community Facilities District No. 2013-1 Annexation No. 1

Land Use Class	Description	Maximum Special Tax Per Lot
4	Entitled Property	\$319.52 per Lot

On each July 1 following the Base Year (i.e., July 1, 2024), the Maximum Special Tax Rates in Table 2 shall be increased in accordance with the Annual Escalation Factor.

3. Tax-Exempt Property

No Special Tax shall be levied on Tax-Exempt Property.

4. Multiple Land Use Classes

In some instances an Assessor's Parcel may contain more than one Land Use Class. The Maximum Special Tax levied on an Assessor's Parcel shall be the sum of the Maximum Special Tax levies that can be imposed on all Land Use Classes located on that Assessor's Parcel.

D. <u>METHOD OF APPORTIONMENT OF THE SPECIAL TAX</u>

Commencing with Fiscal Year 2024-25, and for each subsequent Fiscal Year, the District Administrator shall calculate the Special Tax Requirement based on the definitions in Section A and levy the Special Tax as follows until the amount of the Special Tax levied equals the Special Tax Requirement. First, the Special Tax shall be levied each Fiscal Year on each Assessor's Parcel of Developed Property Proportionately between Developed Single-Family Residence and Developed Multi-Family Residence up to 100% of the applicable Maximum Special Tax shall be levied each Fiscal Year on each Assessor's Parcel of Entitled Property up to 100% of the applicable Maximum Special Tax shall be levied each Fiscal Year on each Assessor's Parcel of Entitled Property up to 100% of the applicable Maximum Special Tax for Entitled Property.

E. <u>PREPAYMENT OF THE SPECIAL TAX</u>

The Special Tax obligation of an Assessor's Parcel of Taxable Property classified as Entitled Property may be prepaid for a 30-year period prior to the issuance of a Certificate of Occupancy. The prepayment amount for an Assessor's Parcel classified as Entitled Property is shown in Table 3 below.

Land Use Type	Special Tax
Residential	
Single-Family Residence	\$7,682.82 per Unit
Multi-Family Residence	\$7,040.58 per Unit

TABLE 3Entitled Property30-Year Prepayment Amount

For Assessor's Parcels that prepay their Special Tax obligation, for the first 30 years of occupancy, no special tax shall be levied. Once an Assessor's Parcel has been occupied for thirty (30) years, such Assessor's Parcel shall be subject to the applicable Special Tax in the subsequent Fiscal Year following the 30th year of the issuance of the original Certificate of Occupancy.

F. <u>APPEALS</u>

Any taxpayer that believes that the amount of the Special Tax assigned to an Assessor's Parcel is in error may file a written notice with the District Administrator appealing the levy of the Special Tax. This notice is required to be filed with the District Administrator during the Fiscal Year the error is believed to have occurred. The District Administrator or designee will then promptly review the appeal and, if necessary, meet with the taxpayer. If the District Administrator verifies that the tax should be changed, the Special Tax levy shall be corrected and, if applicable in any case, a refund shall be granted.

G. <u>EXEMPTIONS</u>

No Special Tax shall be levied on Non-Residential Property, Undeveloped Property, Property Owner Association Property or Public Property.

H. <u>MANNER OF COLLECTION</u>

Special Tax as levied pursuant to Section D above shall be collected in the same manner and at the same time as ordinary ad valorem property taxes; provided, however, that the District Administrator may directly bill the Special Tax, may collect Special Taxes at a different time or in a different manner if necessary to meet the financial obligations of the District or as otherwise determined appropriate by the District Administrator.

I. <u>TERM OF SPECIAL TAX</u>

After the establishment of the Annexation, the City Council may reexamine, if deemed necessary by City Council, the necessity of the continuance of the Special Tax through the preparation of a Fiscal Impact Analysis, otherwise the Special Tax shall be levied in perpetuity.

EXHIBIT B TO RESOLUTION OF ANNEXATION

City of Madera

Community Facilities District No. 2013-1, Annexation No. 1

OFFICIAL BALLOT

SPECIAL TAX ANNEXATION ELECTION

This ballot is for the special landowner election. You must return this ballot in the enclosed envelope to the office of the City Clerk of the City of Madera no later than 6:00 o'clock p.m. on Wednesday, September 6, 2023 either by mail or in person. The City Clerk's office is located at City Hall, 205 W Fourth Street, Madera, California, 93637.

To vote, mark in the voting square after the word "YES" or after the word "NO". For a list of acceptable marks, please refer to the back of this ballot.

If you wrongly mark, tear, or deface this ballot, return it to the City Clerk of the City of Madera and obtain another.

BALLOT MEASURE: Shall the City of Madera, by and for its Community Facilities District No. 2013-1 (the "CFD"), be authorized to levy special taxes within the territory annexed to the CFD pursuant to and as described in the Resolution of Intention of the City of Madera adopted by its Council on August 2, 2023?

YES:	
NO:	

By execution in the space provided below, you also confirm your waiver of the time limit pertaining to the conduct of the election and any requirement for notice of election and analysis and arguments with respect to the ballot measure, as such waivers are described and permitted by Section 53326 (a) and 53327 (b) of the California Government Code.

Acres Owned Within Territory Annexed:

Number of Votes:

Property Owner:

Property Owner/ Authorized Representative Signature:

ATTACHMENT 2 Resolution of Results of Election

Including: Exhibit A – Statement of Votes Cast Exhibit B – Annexation No. 1 Map Exhibit C – List of Properties

RESOLUTION NO.

RESOLUTION OF THE CITY COUNCIL OF THE CITY OF MADERA, CALIFORNIA, MAKING CERTAIN FINDINGS, DECLARING AND CERTIFYING THE RESULTS OF A SPECIAL ELECTION, AND ADDING THE TERRITORY IDENTIFIED AS ANNEXATION NO. 1 TO COMMUNITY FACILITIES DISTRICT NO. 2013-1 (PUBLIC SERVICES)

WHEREAS, the City Council of the City of Madera (the "City Council"), has previously formed a Community Facilities District pursuant to the provisions of the "Mello-Roos Community Facilities Act of 1982", being Chapter 2.5, Part 1, Division 2, Title 5 of the Government Code of the State of California, said Article 3.5 thereof. The existing Community Facilities District being designated as Community Facilities District No. 2013-1 (Public Services) (hereafter referred to as "CFD No. 2013-1"); and

WHEREAS, the City Council initiated proceedings to annex certain territory known as Madera Place Apartments being the second phase of the Madera Family Apartment Project (hereafter referred to as "Annexation No. 1") to Community Facilities District No. 2013-1. Annexation No. 1 will consist of 32 affordable multifamily residential units located on the east side of Stadium Road between Milano Lane & West Pecan Avenue; and

WHEREAS, the City Council, following a public hearing on the annexation and special taxes, adopted a resolution calling an election and duly held an election in the area of Annexation No. 1 on September 6, 2023; and

WHEREAS, at this time the unanimous consent to the annexation of Annexation No. 1 has been received from the property owner or owners of such territory; and

WHEREAS, twelve (12) or more registered voters have not resided within the territory of Annexation No. 1 for each of the ninety (90) days preceding September 6, 2023, therefore, pursuant to the Act the qualified electors of Annexation No. 1 shall be the "landowners" of Annexation No. 1 as such term is defined in Government Code Section 53317(f), and each such landowner who is the owner of record, or the authorized representative thereof, shall have one vote for each acre or portion of an acre of land that she or he owns within Annexation No. 1; and

WHEREAS, the time limit specified by the Act for conducting an election to submit the levy of the special taxes on the property within Annexation No. 1 to the qualified electors of Annexation No. 1 and the requirements for impartial analysis and ballot arguments have been waived with the unanimous consent of the qualified electors of Annexation No. 1; and

WHEREAS, the City Clerk of the City of Madera has caused ballots to be distributed to the qualified electors of Annexation No. 1, has received, and canvassed such ballots and made a

report to the City Council regarding the results of such canvas, a copy of which is attached as Exhibit A hereto and incorporated herein by this reference; and

WHEREAS, at this time the measure voted upon did receive the favorable two-thirds vote of the qualified electors, and the City Council desires to declare the results of the election; and

WHEREAS, a map showing the territory to be annexed and designated as Annexation No. 1 (hereafter referred to as the "Annexation Map"), a copy of which is attached as Exhibit B hereto and incorporated herein by this reference, and a list of Assessor Parcel Numbers and landowners, a copy of which is attached as Exhibit C hereto and incorporated herein by this reference, has been submitted to the City Council.

NOW, THEREFORE, BE IT RESOLVED, determined and ordered by the City Council for the City of Madera Community Facilities District No. 2013-1, Annexation No. 1 as follows:

SECTION 1. The above recitals are all true and correct and incorporated herein.

SECTION 2. This City Council does hereby determine as follows:

(a) The canvass of the votes cast in the Property to be annexed to the District at the special election held in the territory of Annexation No. 1 on September 6, 2023, as shown in the Certificate of Election Official and Statement of Votes Cast is hereby approved and confirmed.

(b) The unanimous consent to the annexation of Annexation No. 1 to CFD No. 2013-1 has been given by all of the owners within Annexation No. 1, and such consent shall be kept on file in the Office of the City Clerk.

(c) Twelve (12) or more registered voters have not resided within the territory of Annexation No. 1 for each of the ninety (90) days preceding September 6, 2023, therefore, pursuant to the Act the qualified electors of Annexation No. 1 shall be the "landowners" of such Annexation No. 1 as such term is defined in Government Code Section 53317(f).

(d) The qualified electors of Annexation No. 1 have voted in favor of the levy of special taxes within Annexation No. 1 upon its annexation to CFD No. 2013-1.

SECTION 3. The boundaries and parcels of territory within Annexation No. 1 and on which special taxes will be levied in order to pay for the costs and expenses of authorized public services are shown on the Annexation Map as submitted to and hereby approved by this City Council.

SECTION 4. The City Council does hereby determine and declare that Annexation No. 1 is now added to and becomes a part of CFD No. 2013-1. The City Council, acting as the legislative body of CFD No. 2013-1, is hereby empowered to levy the authorized special tax within Annexation No. 1 and hereby authorizes the levy of a Special Tax at the Rate and Method of Apportionment set forth in Exhibit A to the Resolution Authorizing Annexation, Authorizing levy of Special Tax, and Calling Special Election.

SECTION 5. Immediately upon adoption of this Resolution, notice shall be given as follows:

- A. A copy of the Annexation Map as approved shall be filed in the Office of the County Recorder not later than fifteen (15) days after the date of adoption of this Resolution.
- B. An Amendment No. 1 to the Amended Notice of Special Tax Lien shall be recorded in the Office of the County Recorder no later than fifteen (15) days after the date of adoption of this Resolution. For any Assessor's Parcel that prepays it Special Tax obligation for the first 30 years from the issuance of the original Certificate of Occupancy for the property, the special tax levy shall be deemed to be paid and fully satisfied during the time covered by the prepayment and no further levy need be assessed during that period. Once the prepayment period has run, likely not earlier than Fiscal Year 2053-54, the regular payment process shall resume for the special tax levy.
- **SECTION 6**. This resolution is effective immediately.

Exhibit A Certificate of Election Official and Statement of Votes Cast

STATE OF CALIFORNIA)
COUNTY OF MADERA) ss.
CITY OF MADERA)

The undersigned, ELECTION OFFICIAL OF THE CITY OF MADERA, COUNTY OF MADERA, STATE OF CALIFORNIA, DOES HEREBY CERTIFY that pursuant to the provisions of Section 53326 of the Government Code and Division 12, commencing with Section 17000 of the Elections Code of the State of California, I did canvass the returns of the votes cast at the

CITY OF MADERA COMMUNITY FACILITIES DISTRICT NO. 2013-1 ANNEXATION NO. 1 SPECIAL ELECTION

held in the City of Madera, on September 6, 2023.

I FURTHER CERTIFY that this Statement of Votes Cast shows the whole number of votes cast in the area proposed to be annexed, Annexation No. 1 to Community Facilities District No. 2013-1 of the City of Madera for or against the Measure are full, true and correct.

VOTES CASTED:

YES	
NO	

WITNESS my hand this _____ day of _____, 2023

Alicia Gonzales, City Clerk City of Madera

Exhibit B Annexation Map

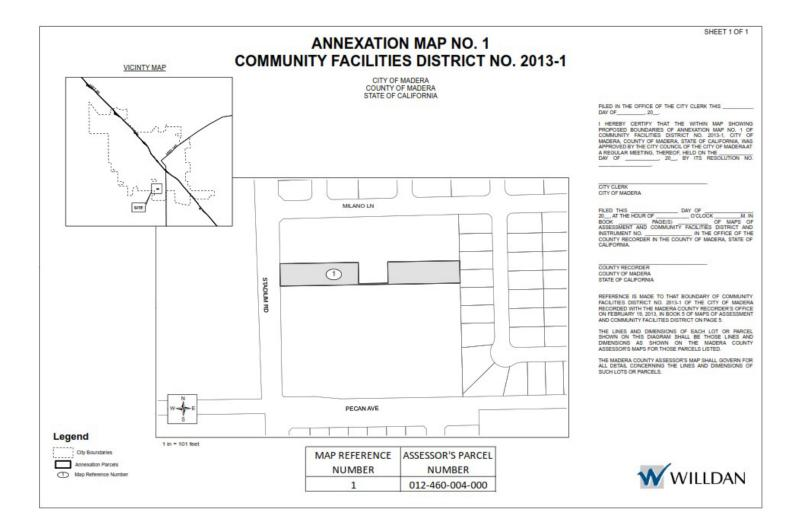


Exhibit C List of Assessor Parcel Numbers and Landowners

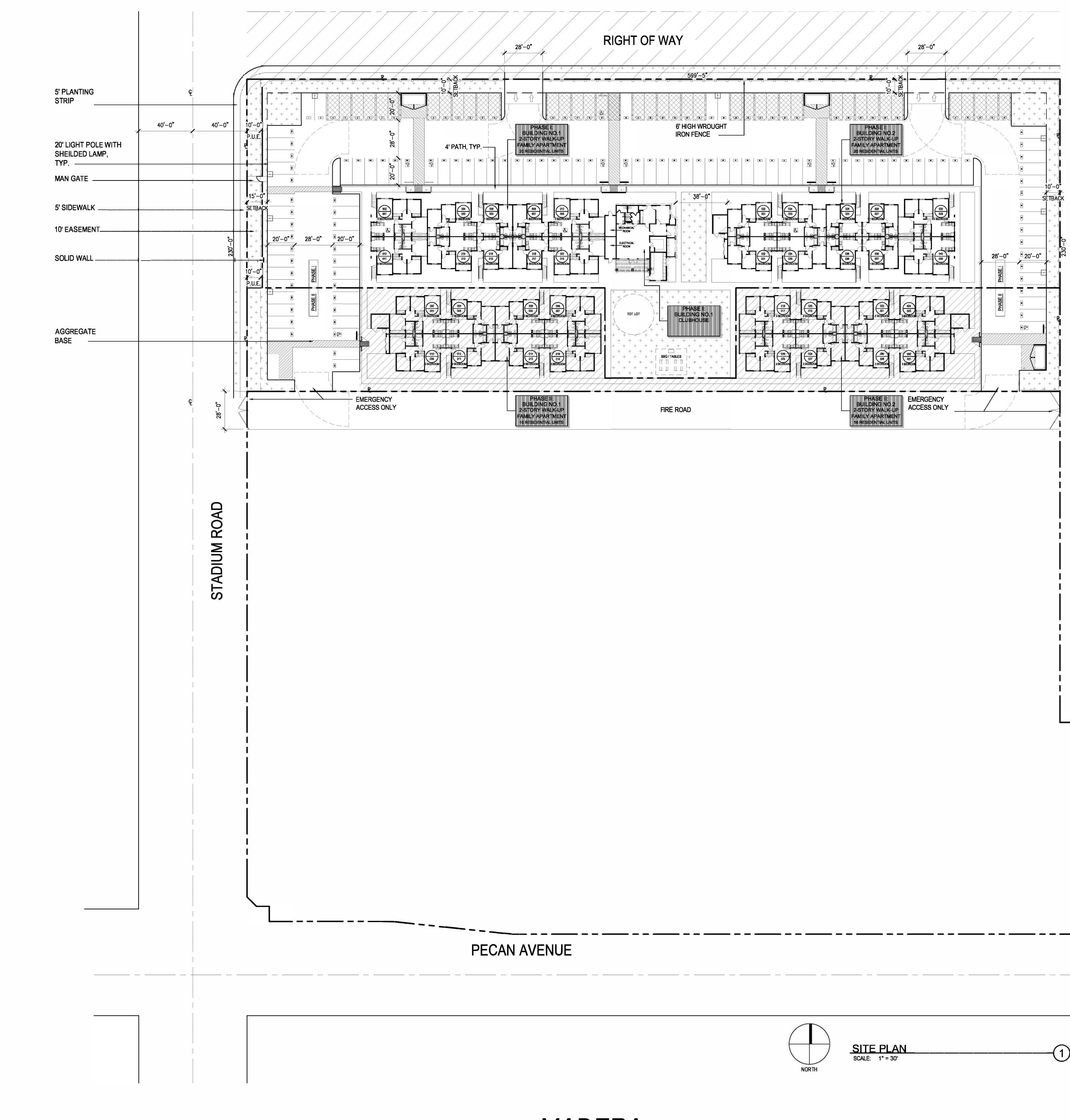
<u>APN</u>

012-460-004-000

<u>Landowner</u>

Madera 2 L P

ATTACHMENT 3 Madera Family/Place Apartments Site Plan



JOHN COTTON ARCHITECTS, INC. TELEPHONE: (310) 558-8616 3816 MAIN STREET FACSIMILE: (310) 558-8676 WEB PAGE: WWW.JOHNCOTTONARCH.COM CULVER CITY, CALIFORNIA 90232

MADERA FAMILY APARTMENTS

	APARTMENTS		
(2) 2-STORY APAI	RTMENT BUILDINGS		
	ESIDENTIAL APARTM	IENT UNITS	
CLUBHOUSE IN B	uilding No.1		
PHASE I:			
PROJECT SITE SUMMARY:			
TOTAL SITE AREA:	98,	,598 SF (226 AC	RES) (100%)
TOTAL PARKING AREA:	54,	,718 SF	
TOTAL LOT AREA:	41,	,504 SF	
TOTAL BUILDING FOOTPRINT:		•	EA COVERAGE = 4
TOTAL OPEN AREA:		•	REA OF LOT = 55%
UNITS DENSITY PER ACRE	17.7	UNITS PER ACR	E
PHASE I: BUILDING AREA SUMMARY:			
BUILDING AREA SUMMART:			
BUILDING AREA PROVIDED PER FL			
BUILDING AREA:	GROUND LEVEL FLOOR PLAN	SECOND LEVEL FLOOR PLAN	TOTAL BUILDING AREA
BUILDING NO.1 AREA:	10,169 SF	7,995 SF	18,164 SF
BUILDING NO.2 AREA:	7,548 SF	7,548 SF	15,098 SF
TOTAL BUILDINGS AREA:			33,260SF
PHASE I:			
BUILDING FOOTPRINT SUMMARY:			
BUILDING NO.1 FOOTPRINT AREA	: 10,609 SF		
BUILDING NO.2 FOOTPRINT AREA	: 7,971 SF		
TOTAL BUILDINGS FOOTPRINT AF	REA: 18,580 SF		
PHASE I:			
RESIDENTIAL UNIT SUMMARY:			
1 BEDROOM APARTMENT UNIT @ :			
2 BEDROOM APARTMENT UNIT @	: 793 SF 12 APAR	TMENT UNITS	
3 BEDROOM APARTMENT UNIT @			
TOTAL RESIDENTIAL APARTMENT	UNITS: 40 APART	TMENT UNITS	
PARKING SUMMARY:			
NOTE: PARKING SUMMARY IS FOR PHASE	E LAND PHASE II		
STANDARD PARKING SPACES:	93 STANDAR	D PARKING SPA	CES
STANDARD PARKING SPACES:		BLE PARKING S	PACE
STANDARD PARKING SPACES:	8 ACCESSI		NG SPACE
STANDARD PARKING SPACES:		BLE VAN PARKI	
STANDARD PARKING SPACES:	1 ACCESSI		ACES PROVIDED
	1 ACCESSI 102 STANDAI	RD PARKING SP	ACES PROVIDED
SUB-TOTAL:	1 ACCESSI 102 STANDAI 40 COVEREI	RD PARKING SP D PARKING SPA	ACES PROVIDED
SUB-TOTAL: COVERED PARKING SPACES:	1 ACCESSI 102 STANDAI 40 COVEREI 1 ACCESSI	RD PARKING SP D PARKING SPA BLE PARKING S	ACES PROVIDED CES PROVIDED PACE
SUB-TOTAL: COVERED PARKING SPACES: SUB-TOTAL:	1 ACCESSI 102 STANDAI 40 COVEREI 1 ACCESSI 41 COVERE	RD PARKING SP D PARKING SPA IBLE PARKING S D PARKING SPA	ACES PROVIDED CES PROVIDED PACE ACES PROVIDED
SUB-TOTAL: COVERED PARKING SPACES:	1 ACCESSI 102 STANDAI 40 COVEREI 1 ACCESSI 41 COVERE	RD PARKING SP D PARKING SPA BLE PARKING S	ACES PROVIDED CES PROVIDED PACE ACES PROVIDED

DEVELOPED BY: CORPORATION FOR BETTER HO

(2) 2-STORY APARTM 36 TOTAL RESID PHASE II: PROJECT SITE SUMMARY:			
PHASE II:	DENTIAL APARTN	IENT UNITS	
TOTAL SITE AREA:	39.	,2 73 SF (0.90 ACR	ES) (100%)
TOTAL PARKING AREA:		OTED UNDER PH/	
TOTAL LOT AREA:	28,733 SF		
TOTAL BUILDING FOOTPRINT:	15,340 SF (LOT AREA COVERAGE = 539		
TOTAL OPEN AREA:	13,393 SF (OPEN AREA OF LOT = 47%)		
UNITS DENSITY PER ACRE	40 UNITS PER ACRE		
PHASE II:			
BUILDING AREA SUMMARY:			
BUILDING AREA PROVIDED PER FLOO	R:		
	GROUND	SECOND	TOTAL
	LEVEL FLOOR PLAN	LEVEL FLOOR PLAN	BUILDING AREA
BUILDING NO.1 AREA:	7,312 SF	7,312 SF	14,624 SF
BUILDING NO.2 AREA:	7,312 SF	7,312 SF	14,824 SF
TOTAL BUILDINGS AREA:			29,248 SF
PHASE I:			
BUILDING FOOTPRINT SUMMARY: BUILDING NO.1 FOOTPRINT AREA:	7,670 SF		
BUILDING NO.2 FOOTPRINT AREA:	7,670 SF		
TOTAL BUILDINGS FOOTPRINT AREA:	· · · · · · · · · · · · · · · · · · ·		
TOTAL DUILDINGS FUUTERINT AREA.	10,010 01		
PHASE II: RESIDENTIAL UNIT SUMMARY:			

3 BEDROOM APARTMENT UNIT @: 1,027 SF 16 APARTMENT UNITS TOTAL RESIDENTIAL APARTMENT UNITS: 32 APARTMENT UNITS

INDICATES PHASE II AREA OF WORK

The above drawings, specifications, ideas, designs and arrangements represented thereby are and shall remain property of the Architect (John Cotton Architects, Inc.), and no part thereof shall be copied, disclosed to others or used in connection with any other project other than the specific project for which they have been prepared and developed, without the written consent of the Architect (John Cotton Architects, Inc.). Visual contact with these drawings or specifications shall constitute conclusive evidence of acceptance of these restrictions. Written dimensions on these drawings shall have precedence over scaled dimensions. Contractors shall verify and be responsible for all dimensions and conditions on the job, and this office must be notified of any variations from the dimensions and conditions shown by these drawings. Shop details must be submitted to this office for approval before proceeding with fabrication. 2012 C

DUSING	Date:	3/7/12
	Ī	

ATTACHMENT 4 CFD 2013-1 Map

01425.0005/919047.1

